
Façade view of Annex looking west.



Detail of Annex entrance loggia.




Overview of the site looking southwest. Note the eight-story State Office Building located behind the Annex. The top of the 10-story parking garage is just visible in the photograph. Note the modern office building in the background.




Overview of the site looking northwest. The State Office Building looms on the left side of the photograph.



Looking southeast from the front entrance of the Annex towards a modern highrise office building.



Looking north along Loyola Avenue from Perdido Street.



Looking north along LaSalle Street from Perdido Street. The 10-story parking garage is on the right side of the photograph. The buildings with varying heights on the left side of the photograph are associated with the proposed New Orleans Medical Historic District.

